# **Time-series investigations of settling particle flux and composition in the deep Canada Basin, Arctic Ocean**

Tim Eglinton<sup>1,2\*</sup>, Steve Manganini<sup>2</sup>, Jerzy Blusztajn<sup>2</sup>, Minkyoung Kim<sup>3</sup>, Jeomshik Hwang<sup>3</sup>, Daniel Montlucon<sup>1</sup>, Rick Krishfield<sup>2</sup>, Cameron McIntyre<sup>1</sup> <sup>1</sup>ETH-Zürich, Switzerland; <sup>2</sup>Woods Hole Oceanographic Institution, USA; <sup>3</sup>Pohang University of Science & Technology, South Korea.

\*Correspondence: <u>timothy.eglinton@erdw.ethz.ch</u>

### Background

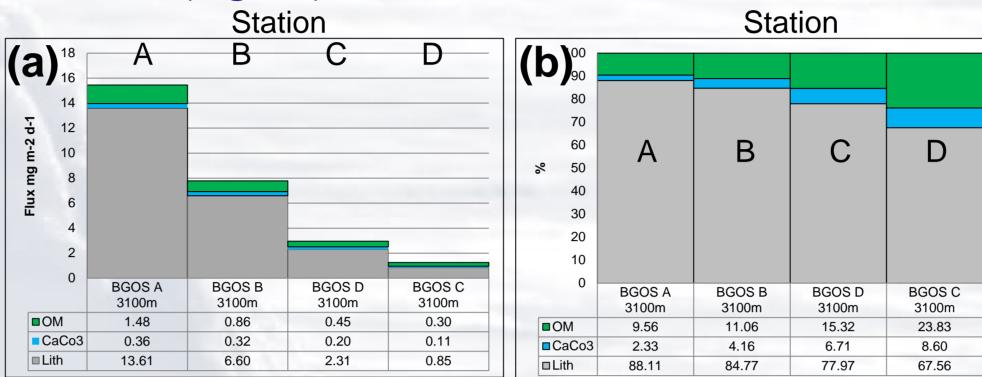
#### Motivation

- The central Arctic Ocean is currently experiencing dramatic change in relation to regional and global warming. Marked decreases in sea ice cover are accompanied by changes in freshwater, carbon and nutrient fluxes from surrounding continents.
- In an effort to further our understanding of biogeochemical processes in the cryopelagic Arctic Ocean, as well future pertubations to this system, we are undertaking time-series

## **Observations**

#### **Spatial Variability in Mass & Component Fluxes**

- Particulate matter fluxes to the deep Canada Basin are uniformly low (< 20 mg m<sup>-2</sup> d<sup>-1</sup>, Fig. 4a).
- Particulate fluxes are dominated (67 88%) by lithogenic material (Fig. 4b).



## **Observations**

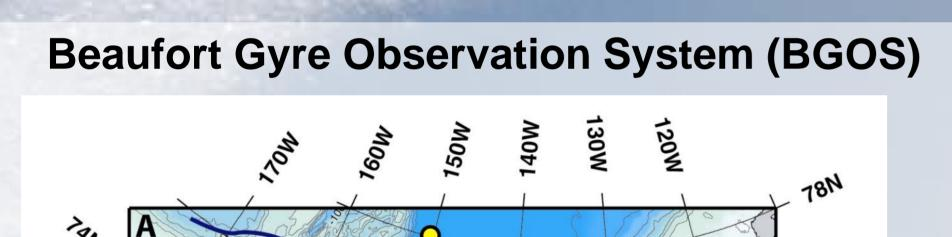
#### **Organic Matter Composition & Provenance**

- Strong correlation between organic matter <sup>14</sup>C age & Al (lithogenic) content (Fig. 8). High proportion of pre-aged POC (<sup>14</sup>C age: 1–4 kyr; Fig. 5d & 8).
- Comparison of Nd isotopic composition (detrital fraction) of sediment trap samples and source inputs indicates spatial and temporal variability in provenance of advected particles (Fig. 9).

investigations of particle fluxes to seasonally and permanently ice-covered regions of the deep Canada Basin (**Fig. 1 & 2**).

#### Approach

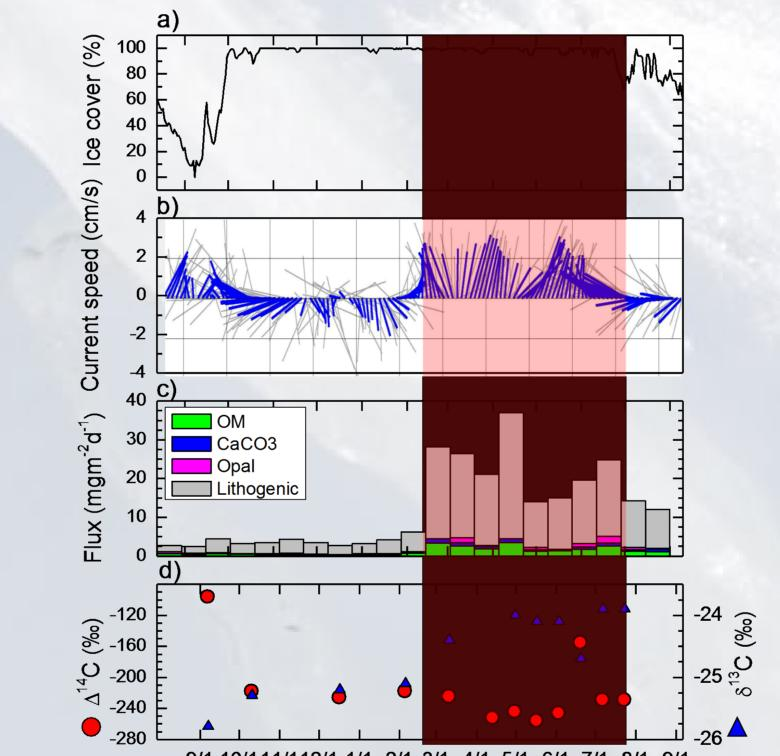
- Quasi-continuous observations since 2004 (Fig. 3) from a bottom-tethered time-series sediment trap deployed at ~3000 m (800 mab) in the southwest Canada Basin (Station A, 75°N, 150°W, Fig. 1) as part of the Beaufort Gyre Observation System (BGOS).
- Time-series traps have also been deployed at different depths at Station A, and in different quadrants of the basin (Station B, C & D; Figs. 1 & 2).
- Assessment of biogeochemical fluxes: particulate organic carbon (POC), particulate inorganic carbon (PIC), biogenic Si, and lithogenic particles.
- Assessment of organic matter composition (<sup>13</sup>C, <sup>14</sup>C, C/N)
- Assessment of particle provenance (εNd).

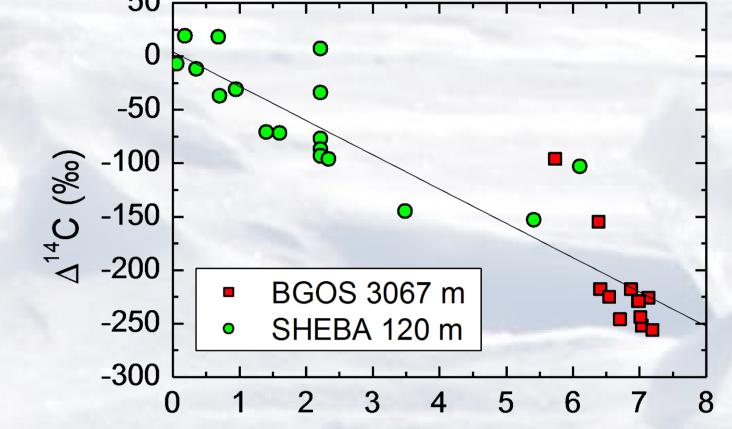


**Figure 4**. Sediment trap integrated data (3100 m; 2004 - 2010) for Stn A, B, C & D: (a) Component flux; (b) Normalized component concentrations.

#### Intra- & Inter-annual Flux Variability

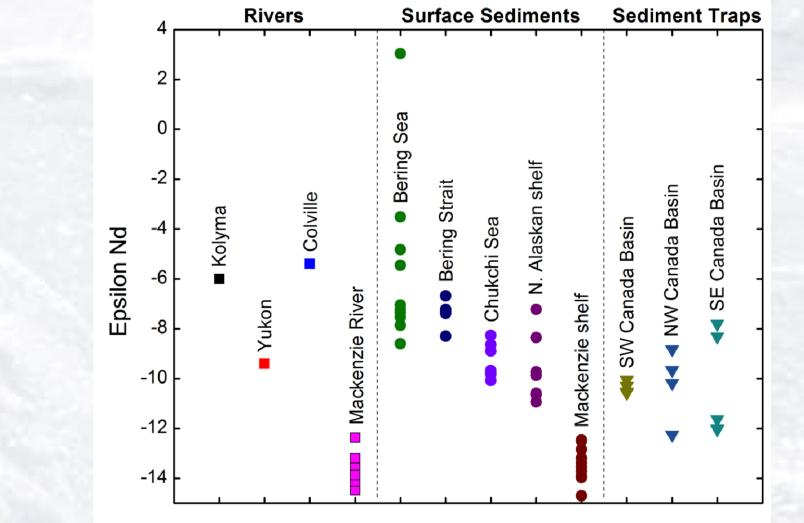
- Particle fluxes are generally highest in late winter (maximum ice cover) (Fig. 5c).
- Particulate fluxes are consistently low relative to those in other ocean basins. The higher fluxes in 2008 are due to a pulse of lithogenic particles (Fig. 6a,b).





#### Aluminum (%)

**Figure 8**. Relationship between AI content and <sup>14</sup>C content of POC in Canada Basin sinking particles intercepted at 120 m (SHEBA program, 1997; Fig. 3) and at 3100 m (BGOS Stn A; 2004).



**Figure 9**. Neodymium isotopic composition (detrital fraction) of Canada Basin sinking particulate matter and proximal fluvial and marine surface sediment sources.

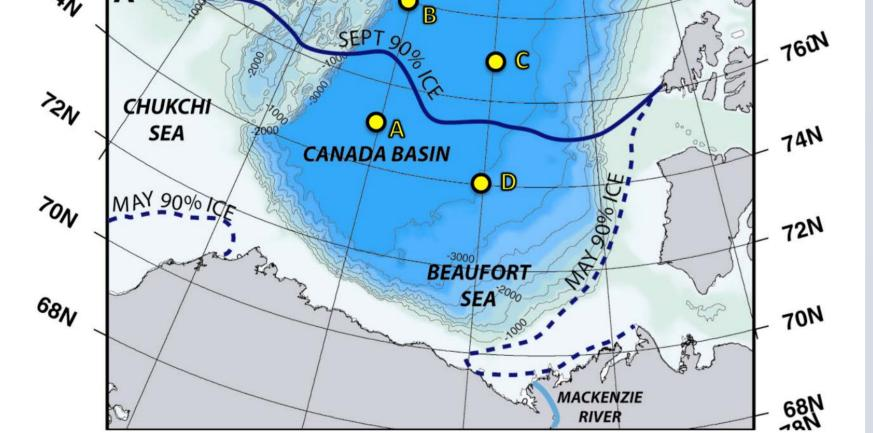


Figure 1. Location of sediment trap moorings in the Canada Basin

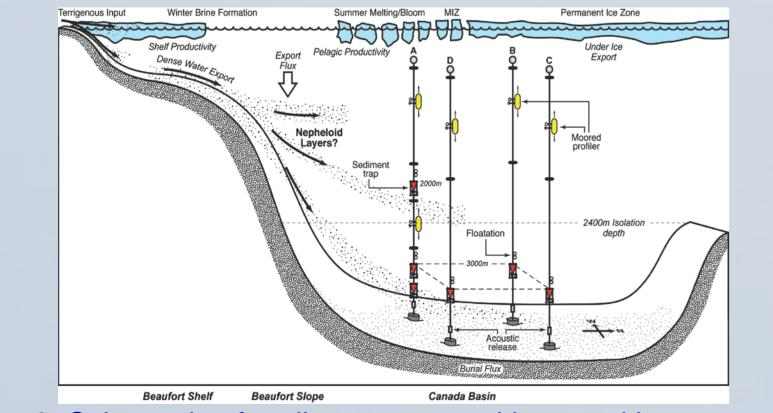
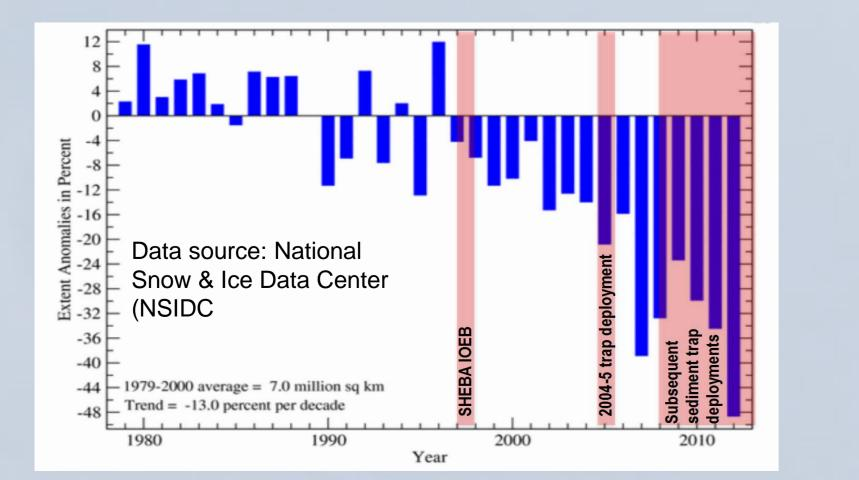
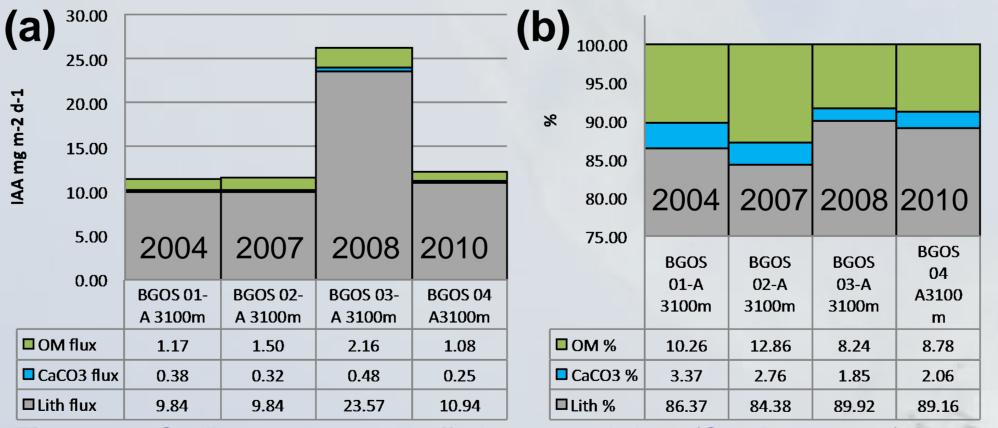


Figure 2. Schematic of sediment trap positions and key processes



9/1 10/111/112/1 1/1 2/1 3/1 4/1 5/1 6/1 7/1 8/1 9/1 2004 Date 2005 Figure 5. Time-series sediment trap (Stn A, 3100 m) and ancillary data (2004-5): (a) Ice cover; (b) Current speed & trajectory; (c) Component flux; (d) POC stable carbon isotopes ( $\delta^{13}$ C) and radiocarbon ( $\Delta^{14}$ C).



**Figure 6**. Sediment trap annually integrated data (Stn A, 3100 m) for 2004, 2007, 2008, 2010): (a) Component Flux; (b) Normalized component concentrations.

#### **Depth Variability in Fluxes**

Flux increases with depth (= lateral supply), with consistently higher flux at each depth in 2008 vs 2007.

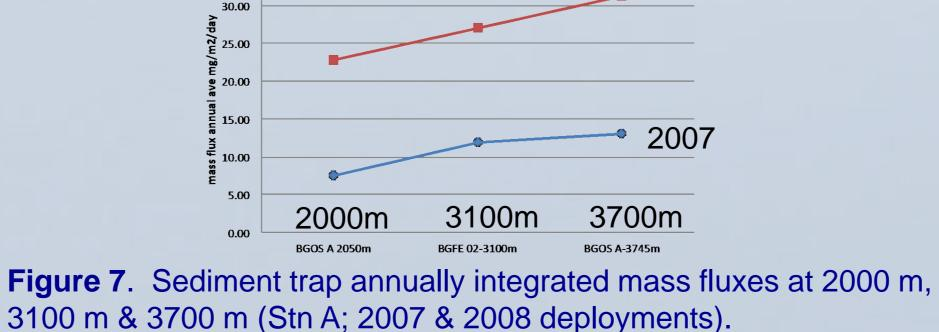
## Summary

- Low particulate and organic matter fluxes to the deep Canada Basin indicate a very weak biological pump.
- Predominance of lithogenic material and pre-aged aged (<sup>14</sup>C age, ~1-4 kyr) organic carbon, with higher fluxes at depth & during maximum ice extent, indicate lateral advection from surrounding margins as the dominant mode of particle supply to the deep basin.
- No evidence of change in the magnitude or nature of C fluxes despite major fluctuations in sea ice cover.
- Key question: Is the Arctic Ocean system robust or poised for abrupt change?

## Acknowledgements

- Sus Honjo, Liviu Giosan, Andrey Proshutinsky, John Toole, John Kemp, Rick Trask (WHOI)
- Robie Macdonald, Fiona McLaughlin (IOS, Canada).
- Roger Francois (UBC, Canada).
- Scientists and crew of Louis S. St. Laurent.





US National Science Foundation and WHOI Arctic Research Initiative for Financial Support.
NOSAMS (WHOI) and the Laboratory for Ion Beam Physics (ETH Zürich) for <sup>14</sup>C measurements.

