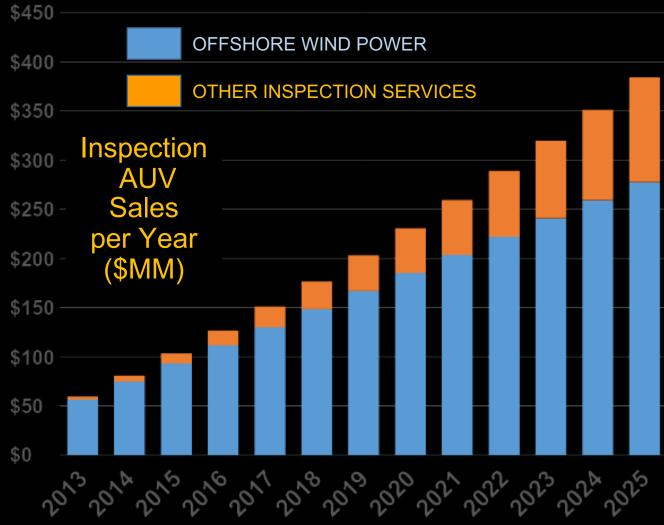
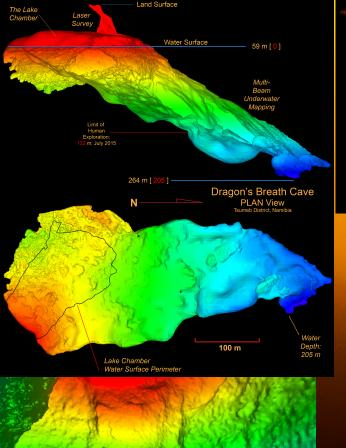
## At the junction of AI, Underwater Science, and Exploration





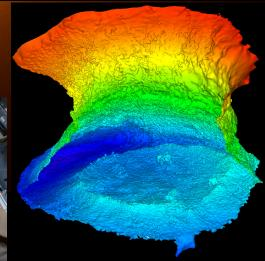




Laser Survey Harasib Shaft Profile View - NS Section Tsumeb District, Namibia Water Surface 122 m [0] The 120 m Ceiling Chamber 2019 80 m x 100 m x 300 m Limit or Human Exploration: 152 m, July 2016

Land Surface
(40 m diameter pit)

387 m [ <mark>265</mark> ] -



Fully autonomous, behavior-based SLAM missions, or 8 km range Supervised Autonomy



Real-time Augmented Reality

## At the junction of AI, Underwater Science, and Exploration



www.sunfishinc.com